### Kings Island Flood Relief Scheme




#### Works Update – 17<sup>th</sup> January 2025

- Area A5/A6 Lee Estate Site. Work is progressing well on the diversions of the Foul Sewer, and the haul road in preparation for the construction of the new embankment
- Area A3 St Mary's Park Site. Permanent fencing is progressing and should be completed in the next week or so. Work is continuing on the stripping of the site, and construction of the haul road, along with the foul sewer diversion.
- Area B3 Courthouse King Johns Castle, Archaeological testing has commenced
- **Area A2 –** The Riverbank walkway behind the Kings Island Community Centre and Creche will be closed from Monday 20<sup>th</sup> until further notice, with no access permitted in the area.




# Area A5 – Lee Estate Haul Road








# Area A3 – St Ita's St/Oliver Plunkett St







### Area A3 – St Ita's Rd/Oliver Plunkett St







#### **Riverbank Walk Closure Information**







#### Kings Island Flood Relief Scheme

For updates, please subscribe to our **FREE TEXT ALERTS** by texting: -

KIFRS to 086 387 6082

For **Email** Updates – Email **KIFRS to KIFRS@wardandburke.com** 

Elaine Cronin – Ward & Burke Liaison Officer – 086 2067467





#### For more Information SCAN ME

